LEGISLATIVE COUNCIL PANEL ON DEVELOPMENT

Study on Land Use Planning for the Closed Area - Draft Concept Plan

Purpose

This paper seeks Members' views on the draft Concept Plan proposed in the consultancy study entitled "Land Use Planning for the Closed Area" (the Study).

Background

2. In September 2006, the Government announced the results of the review of the coverage of the Frontier Closed Area (FCA), proposing to reduce the FCA land coverage from about 2,800 ha to about 800 ha. In September to November 2006, the Government consulted the relevant parties on the review results. Taking account of the comments received during the consultation exercise, the Government announced in January 2008 the finalized plan of further reducing the FCA coverage to about 400 ha. The new FCA boundary will come into effect in phases to tie in with the phased completion of the construction of the proposed boundary fences and associated works for safeguarding the security of the boundary. The first phase is anticipated to be completed around end-2010, and the last phase, around end-2012.

The Study

3. In September 2007, Planning Department (PlanD) commissioned consultants to carry out the Study. The Study aims at formulating a planning framework based on the sustainable development principles. Such planning framework will provide guidance for the conservation and development of the large area to be released from the FCA and for preparation of statutory town plans before the new FCA boundary comes into effect. The Study will also undertake a Strategic Environmental Assessment to provide inputs to ensure that the planning framework would be environmentally acceptable. The area covered by the Study is shown on pages 1 and 2 of the Community Engagement Digest at the **Appendix**.

4. The Study, which commenced prior to the announcement of the finalised plan for reducing the FCA coverage, does not cover the Lok Ma Chau Loop (the Loop), Hoo Hok Wai (HHW) and two patches of land northwest of Lin Ma Hang Village and north of Pak Fu Shan. These areas were originally proposed to be retained in the FCA under the proposal announced in September 2006, and will be excised from the FCA under the finalised plan announced in January 2008. Although they could not be included in the present scope of the Study, PlanD will in conjunction with concerned departments ensure that these areas would be covered by statutory town plans before the coming into effect of the new FCA boundary. For the Loop, the "Hong Kong-Shenzhen Joint Task Force on Boundary District Development" has been set up to explore the feasibility of development on the basis of mutual benefit. A comprehensive study on the feasibility of developing the Loop will be commissioned in this year.

Draft Concept Plan

5. From September to November 2006, the Government consulted the relevant stakeholders on the proposed reduction of the FCA coverage and future uses and developments of the land to be released from the FCA¹. Public views collected included (a) strengthen nature conservation; (b) respect indigenous villagers' rights; (c) promote heritage and eco-tourism; (d) enhance investment opportunity and cross-boundary cooperation; (e) encourage development; and (f) improve local transport linkage and infrastructural provision.

6. Taking into account the public views, the results of the baseline reviews and analysis of development potential and constraints, the Consultants have now prepared a draft Concept Plan for community engagement. Based on the vision of promoting the study area as "A Belt of Conservation, Cultural Heritage and Sustainable Uses between Hong Kong and Shenzhen", the Consultants have put forward a number of conceptual proposals under three themes:

- (a) Theme 1: Strengthen Nature Conservation;
- (b) Theme 2: Conserve Cultural Heritage Resources; and
- (c) Theme 3: Promote Sustainable Uses.

¹ Heung Yee Kuk, Town Planning Board, Advisory Council on the Environment, relevant District Councils and Rural Committees, green groups and the Planning Sub-Committee of the Land and Building Advisory Committee were consulted.

Community Engagement Programme

11. The Study will adopt a two-stage community engagement programme: the first on the draft Concept Plan, which commences in mid-May to August 2008, and the second on the draft Development Plan. Taking into account the public comments received during the first stage community engagement, the proposals in the draft Concept Plan will be refined. Detailed technical assessments will be undertaken to formulate a Draft Development Plan for the second stage community engagement to be held in early 2009. The Study is scheduled for completion in mid-2009.

Advice Sought

12. Members are invited to give views on the draft Concept Plan at the **Appendix**.

Development Bureau May 2008

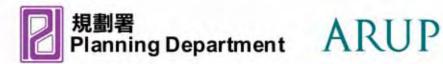
Land Use Planning for the Closed Area











W.V.Wei ville in India

Revised Frontier Closed Area Coverage Eristing Frontier Closed Area Boundary

CONTENTS

Introduction	1-2
Study Methodology	3
Study Area and its Surroundings	4-8
Development Constraints	9-10
Opportunities1	1-12
Initial Community Views1	3-14
Strategic Context 1	5-16
Vision1	7-18
Theme 1: Strengthen Nature Conservation1	9-24
Theme 2: Conserve Cultural Heritage Resources	25-30
Theme 3: Promote Sustainable Uses	1-34
Draft Concept Plan	5-36

INTRODUCTION

Background

Access to the Frontier Closed Area (FCA) has been restricted from the general public since 1951. The FCA consists of many areas of ecological, cultural heritage and landscape significance, which have been undisturbed for decades. These areas include primarily wetlands, fishponds, villages, agricultural fields, woodland, hilly terrain, etc. In January 2008, the Security Bureau announced that about 2,400 hectares of land will be released from the FCA in phases. To guide future development and conservation for the area to be released from the FCA, Planning Department has commissioned a Study to formulate a Land Use Planning Framework.



Study Objective

The study objective is to formulate a Land Use Planning Framework to guide the conservation and development of the area to be released from the FCA, based on the principle of sustainable development.

Guiding Principles

Local traditions and way of life as well as the existing rural landscape will be respected. Proposals would be made having regard to the social and economic needs of the community and the environmental conditions of the FCA with a view to meeting the needs of the present generations but without compromising that of the future generations.

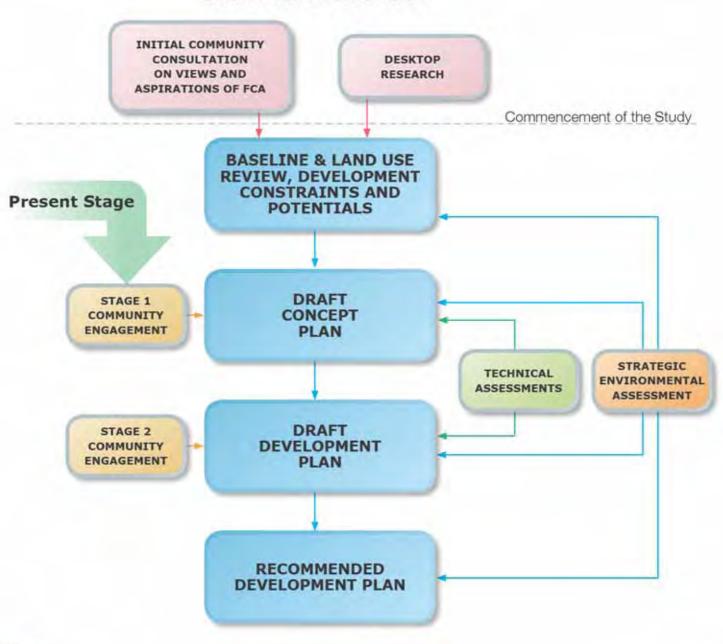


STUDY METHODOLOGY

 Key tasks of the Study include baseline and land use review, identification of constraints and development potential, formulation of a concept plan and associated technical assessments, and formulation of a development plan. A two-stage community engagement programme will be carried out at the critical stages of the Study to build public consensus on the Study proposals.

1018 B. C. B. M.


 In parallel, a Strategic Environmental Assessment is undertaken to provide findings / recommendations to help guide the formulation of an environmentally acceptable planning framework.



STUDY METHODOLOGY

STUDY AREA AND ITS SURROUNDINGS


The Study Area is situated at a strategic location in the northern part of the New Territories, with Shenzhen to its immediate North. It spans approximately 18km from Starling Inlet in the east to Deep Bay in the west. The Study Area is predominantly rural in nature, comprising mostly wetland, natural landscape, hilly terrain, woodland, agriculture land with scattered pockets of flat land and village settlements.



Defaise bit and

STUDY AREA AND ITS SURROUNDINGS

Main Existing Features



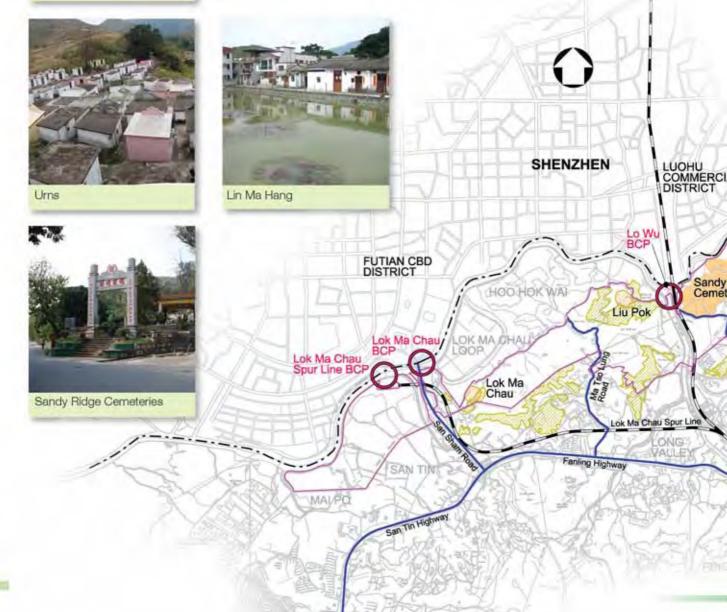
Heung Yuen Wai

Villages

More than 20 villages are scattered within the Study Area. At present about 3,000 persons are living in these villages. Some of these villages contain cultural heritage resources.

Burial Grounds and Cemeteries

Sandy Ridge Cemeteries in Sha Ling are the major land use near Lo Wu Boundary Control Point. Permitted burial grounds for indigenous villagers are scattered throughout the Study Area.




Boundary Control Points (BCPs)

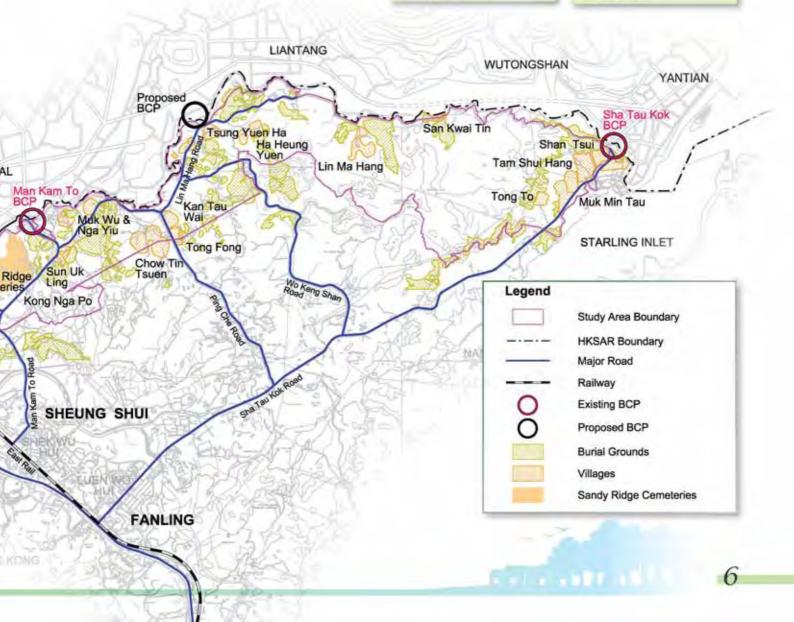
There are five existing BCPs in the Study Area, with the sixth being proposed at Liantang/Heung Yuen Wai. These are the main land crossings (road and rail) for the movement of people and goods between Hong Kong and the Mainland.



Lo Wu Boundary Control Point



Man Kam To Boundary Control Point



STUDY AREA AND ITS SURROUNDINGS



Shenzhen: residential developments in the City



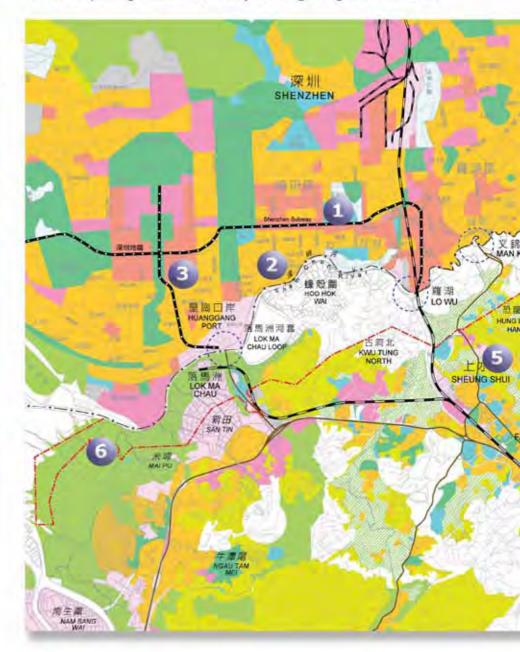
Shenzhen River



Shenzhen CBD: a recent development area mixed with commercial and government uses in Futian as the new city center of Shenzhen

Shenzhen

While FCA falls entirely within the territory of Hong Kong, Shenzhen is located to its north. The Central Business District (CBD) in Futian is close to the Study Area and other residential and commercial uses are developed right at the boundary of Hong Kong and Shenzhen.



Hong Kong

The areas adjacent to the Study Area are predominantly rural in nature. The nearest New Town, Sheung Shui / Fanling, is about 6km away. Open storage and industrial uses are scattered in the Ping Che and Ta Kwu Ling areas.





Open Storage



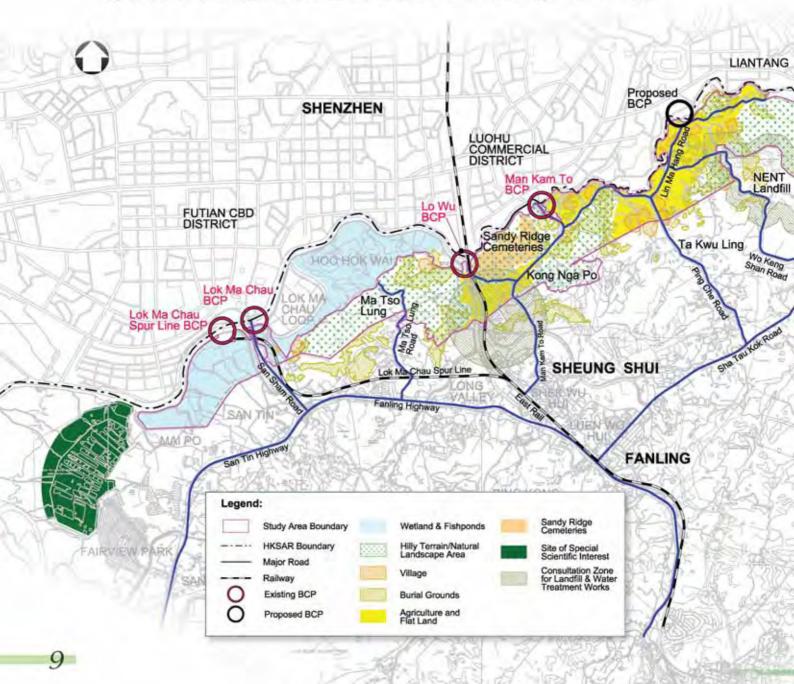


Nature Reserve

Coloraber and


DEVELOPMENT CONSTRAINTS


The Study Area mainly comprises hilly terrain, woodland, wetlands, agriculture land, cemeteries, burial grounds, boundary control points and a number of village settlements. Part of the Study Area is within the Consultation Zones for the North East New Territories Landfill and the Sheung Shui Water Treatment Works. Many of these areas contain features with cultural heritage and landscape value which are worth preserving. Undisturbed woodland mainly concentrates in the eastern portion of the Study Area, while the wetland/fishponds lie in the western portion. Villages and burial grounds are mostly scattered in the middle portion of the Study Area, interspersed with both active and fallow agricultural land. Transport and infrastructural facilities within the Study Area are limited.






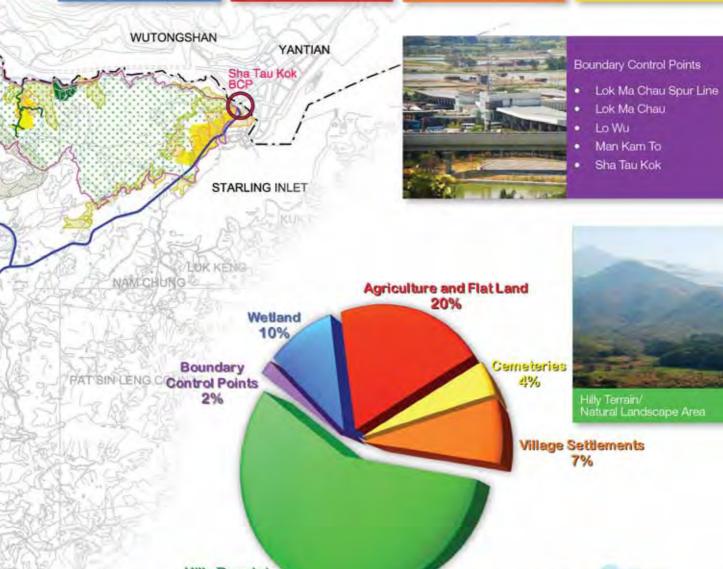
Wetland







Cemeteries



Hilly Terrain/ Natural Landscape Area 57%

10

E e l'al subtra de la

OPPORTUNITIES

Natural Environment

The hilly terrain and secondary woodland in the eastern portion of the Study Area have potential for designation as a Country Park to promote tourism and protect the environment





Culture

- ----

The cultural heritage resources have potential for adaptive re-use and may be linked together to form heritage trails for the promotion of heritage tourism

terror anontal

Agriculture

相宗氏楊

Abandoned farmland could be rehabilitated for green farming/ horticulture to promote living in a sustainable manner



Ecology

Wetland/fishponds could be enhanced as "Eco-Tourism Action Area" with supporting tourism facilities such as "Eco-Lodge" and "Eco-Trails" for the promotion of eco-tourism

Cross Boundary Location

The FCA, strategically located at the boundary between Hong Kong and Shenzhen, provides an opportunity for uses at suitable locations to enhance the functions of the two cities

INITIAL COMMUNITY VIEWS

Public views collected through initial consultation with major stakeholders have all been taken into account in the formulation of the Draft Concept Plan. They can be broadly categorized into the following:

Strengthen Nature Conservation

- Preservation of rural landscape and ecosystem
- · Designation of country park
- Provision of ecological link for animals in the Robin's Nest area and birds in the wetland / fishponds area

Respect Indigenous Villagers' Rights

 Reservation of sufficient land for village houses development

-

Promote Heritage and Eco-Tourism

- Promotion of cultural heritage and Eco-Tourism
- Promotion of adaptive re-use of structures with cultural heritage value
- Provision of facilities such as eco-hiking trail and "Eco-Lodge"











Enhance Investment Opportunity and Cross-Boundary Cooperation

- Open storage and logistics facilities
- Hi-tech/value-added/capital intensive production industries





Encourage Development

- Low-density residential development
- Commercial and business activities






Improve Local Transport Linkage & Infrastructural Provision

- Limited and substandard roads
- Inadequate infrastructures
- Inadequate public transport services



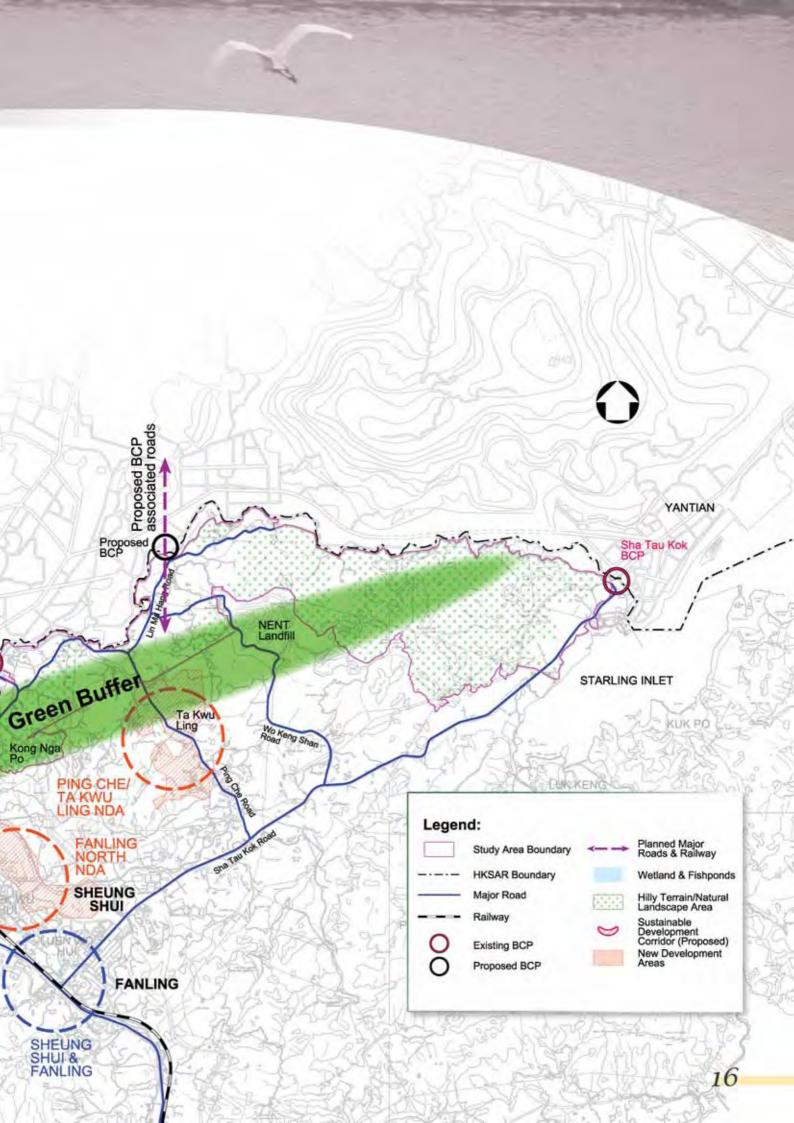




STRATEGIC CONTEXT

- Areas immediately adjacent to the Study Area in Shenzhen, including the core commercial and business areas in Futian and Luohu districts, are highly urbanized. In contrast, vast areas of the Study Area remain undisturbed and are ecologically and environmentally sensitive.
- The strategic boundary location of the Study Area should be capitalized in strengthening cooperation between Hong Kong and Shenzhen bringing mutual benefits to both cities.
- The Study Area could function as a "Green Buffer" between the two cities. While suitable
 developments to capitalize on the strategic boundary location could be concentrated in selected
 areas such as the vicinity of boundary control points, Lok Ma Chau Loop close to the Shenzhen
 Futian commercial area and the New Development Areas (NDAs) at Kwu Tung North, Fanling
 North and Ping Che/Ta Kwu Ling.





VISION

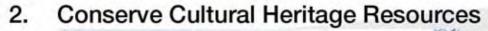
1. Strengthen Nature Conservation



3. Promote Sustainable Uses



A Belt of Conservation, Cultural Heritage and Sustainable Uses between Hong Kong and Shenzhen





Theme 1: Strengthen Nature Conservation

The Study Area is endowed with rich natural resources worthy of conservation. The valuable woodland in the eastern portion and the fishponds/wetlands in the western portion of the Study Area, together with the built and cultural heritage found throughout the Study Area, form the longest strip of Conservation Belt in the northern part of Hong Kong.

Protection of Areas with High Ecological Value

e.g. Ho Sheung Heung Egretry Conservation of one of Hong Kong's largest colonies of egrets

Protection of Areas with High Quality Landscape

Designation of Country Park at Robin's Nest Robin's Nest as Country Park to conserve its ecological and landscape resources including woodland


Protection of Fish Ponds/Wetlands

Enhancement of fish ponds/wetlands

Enhance conservation of fish ponds/wetlands through new measures, viz. management agreements with landowners and public-private partnership, promulgated under the Nature Conservation Policy.













Protection of Agricultural Land

Encouragement of environmentally friendly farming/horticulture on abandoned agricultural land



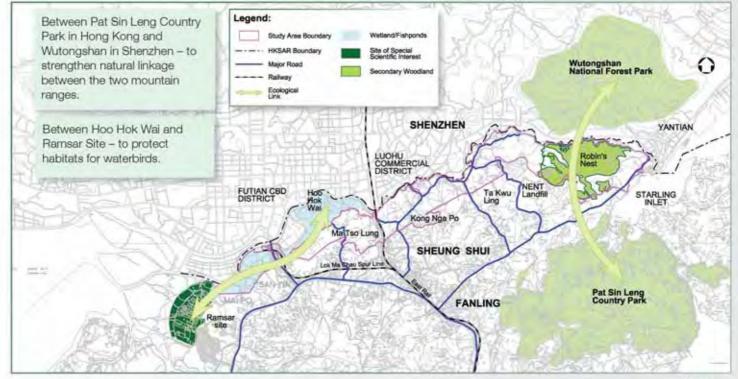


Protection of Sites of Special Scientific Interest (SSSIs)

e.g. Lin Ma Hang Lead Mines SSSI and Lin Ma Hang Stream SSSI

Protection and Strengthening of Ecological Link to Maintain Biodiversity

Conserve existing ecological links from Robin's Nest to Wutongshan and Mai Po to Hoo Hok Wai



Theme 1: Strengthen Nature Conservation

Hiking Trails

Hiking Trails provide opportunity for the community to appreciate natural landscape in the Area.

Trails linking:

- Cheung Shan Monastery and Lin Ma Hang via Robin's Nest; and
- Tai Shek Mo with Lok Ma Chau via Hoo Hok Wai.

Bicycle Routes

Bicycle Routes would facilitate appreciation of natural and rural landscape, fishponds and wetlands between Lok Ma Chau and Lo Wu Ma Tso Lung via the existing Border Road.

Lookout Points

Lookout Points provide visual amenity for visitors. These include hilltops from which inspiring panoramas can be seen on the cross-boundary areas; hillsides, hilltops and valleys, etc. These Lookout Points could be provided at the tophills at Tai Shek Mo and Robin's Nest. Lin Ma Hang Stream SSSI – freshwater fish community

10000

1 A de Marca Vállara

Lin Ma Hang Village



Lin Ma Hang Stream



Robin's Nest



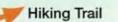
Lin Ma Hang Lead Mines



Wetland near Starling Inlet

Cheung Shan Monastery





Lin Ma Hang Lead Mines SSSI – Important bat roost

a star

Sensitive secondary woodland at Robin's Nest good ecological Inkage with Wutongshan in Shenzhen

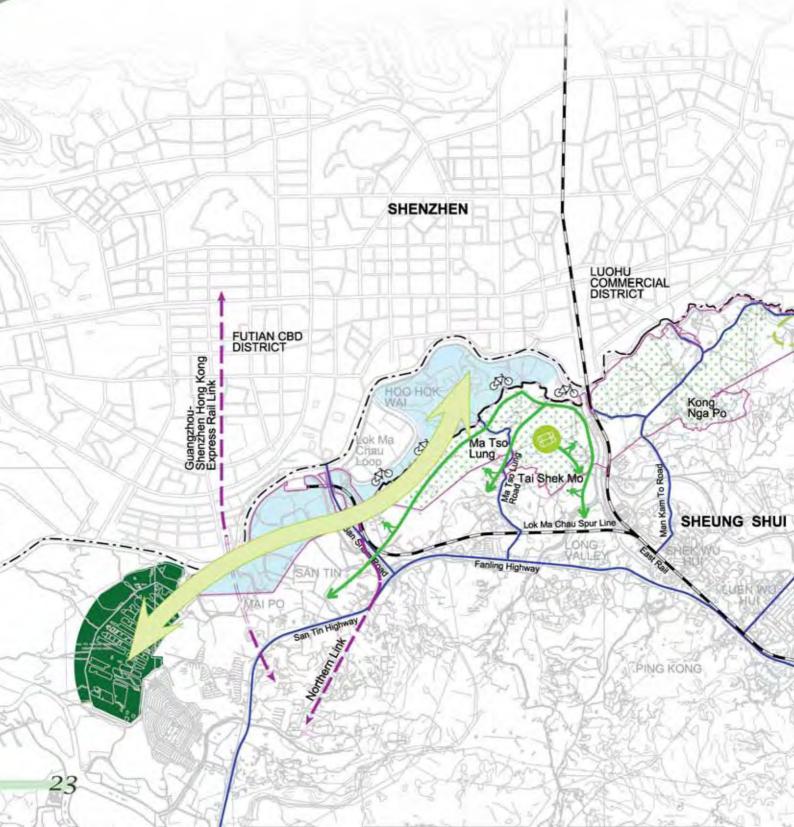
Robin's Nest

Starling Inlet Wetland adjacent to Study Area

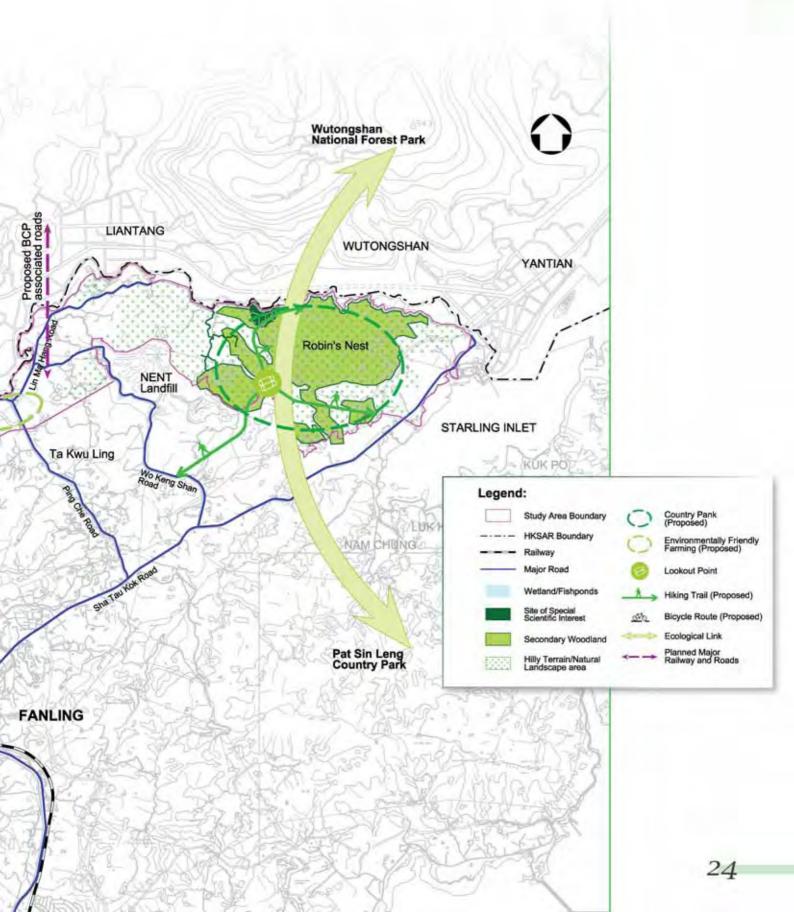
Hiking Trail from Lin Ma Hang to Robin's Nest

Hiking Trails linking Cheung Shan Monastery and Lin Ma Hang via the natural landscape in the Robin's Nest area on the mountainous topography of the eastern portion of the Study Area surrounding Robin's Nest Starling Inlet

Theme 1: Strengthen Nature Conservation







Theme 2: Conserve Cultural Heritage Resources

The natural and cultural heritage resources within the Study Area provide opportunities for cultural heritage and eco-tourism development in a sustainable manner. These individual resources (**Points**) are scattered all over the Study Area, and could be linked up to form **Lines**. These Lines, when grouped together forming a **Surface**, further enhance the potential for development of cultural heritage and eco-tourism with a diversity of activities, including experiencing traditional village life, viewing the diversified rural landscape and the cultural heritage features, and appreciating the wetland/fishponds landscape. The Study Area will provide an ideal recreation outlet for locals and tourists alike.

Graded Buildings:



MacIntosh Fort



Residence of Ip Ting-sz





Ta Kwu Ling Police Station



Historic Buildings & Structures:



Ancestral Hall



Schools/Study Halls



Residential House



Temple



Watch Tower



Entrances Gate



Wooden Plaque





Bridge





Old Well



Earth Shrine



Theme 2: Conserve Cultural Heritage Resources

A "Point-Line-Surface" Approach

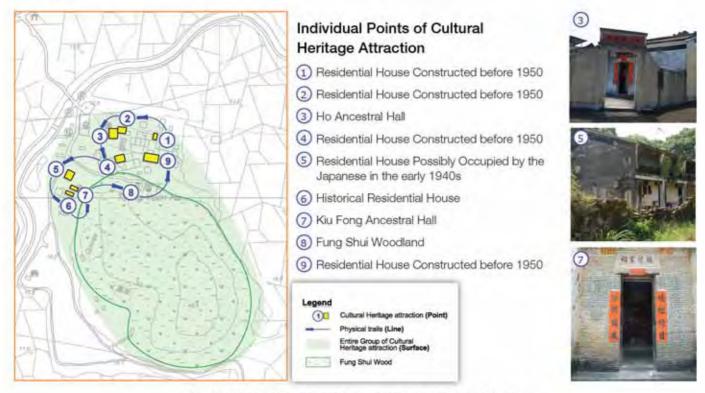
 to bring social vibrancy and boost the local economy in a sustainable manner

Revitalizing individual POINTS (i.e. individual built heritage) of cultural heritage attraction

- · Provide incentives for preservation of building/structures with cultural/heritage value
- Encourage the grouping of features with cultural heritage value for adaptive re-use to add vibrancy to villages and boost the local economy
- Provide incentive to non-governmental organizations for refurbishing vacant houses and disused schools, such as holiday camps, village life experience centres, retirement villages
- · Encourage re-cultivation of fallow agricultural land around villages

Developing LINES (i.e. a trail) to link up points within a cultural heritage cluster

- · Provision of hiking trails to lead visitors from one cultural heritage point to another
- Provision of lookout points for visual appreciation of cultural heritage points from different directions and angles



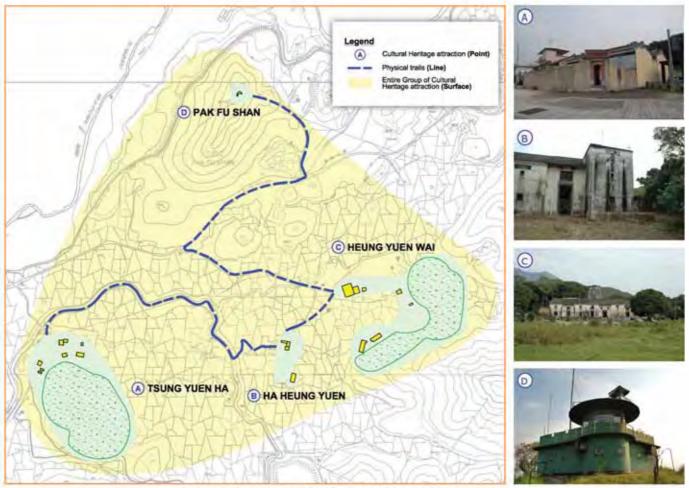
Cultural Heritage Trail Concept for a Typical Village (Tsung Yuen Ha as an example)

Extending lines to form a SURFACE (i.e. an area) with several cultural heritage clusters

· Groups of points and lines would form an overall setting of cultural heritage attractions

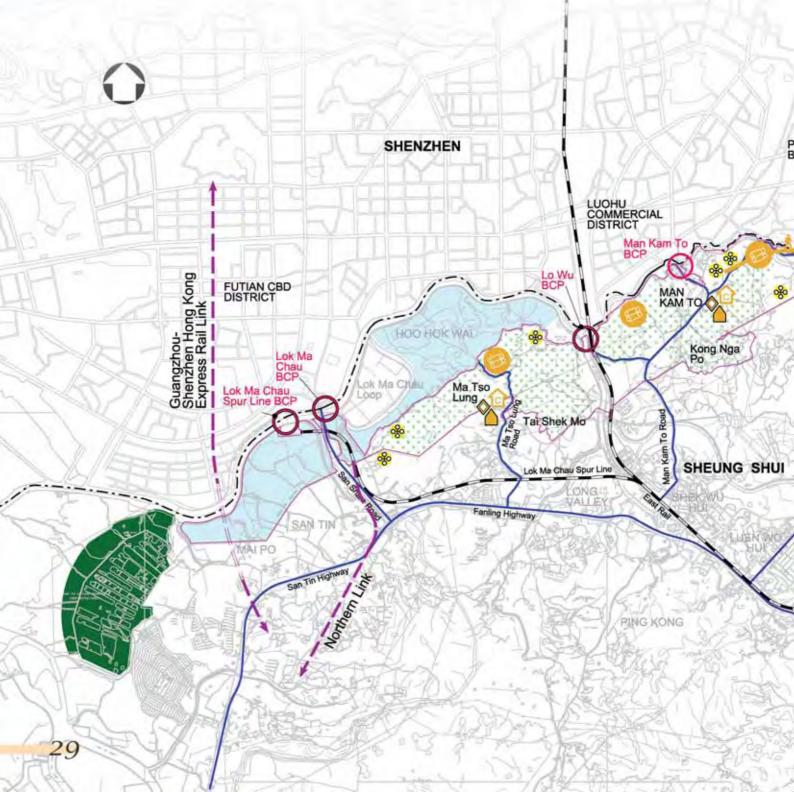
A typical example -

In the central part of the Study Area, a number of villages (e.g. Tsung Yuen Ha, Ha Heung Yuen, Heung Yuen Wai, Chow Tin Tsuen, Fung Wong Wu) have a variety of features with cultural heritage value, a large amount of fallow agricultural land with three MacIntosh Forts (Nam Hang, Nga Yiu, Pak Fu Shan) of Grade II Historical Building status. A cultural heritage setting could be fostered by integrating these historic features with the village settlements and fallow land through a "Point-Line-Surface" approach.

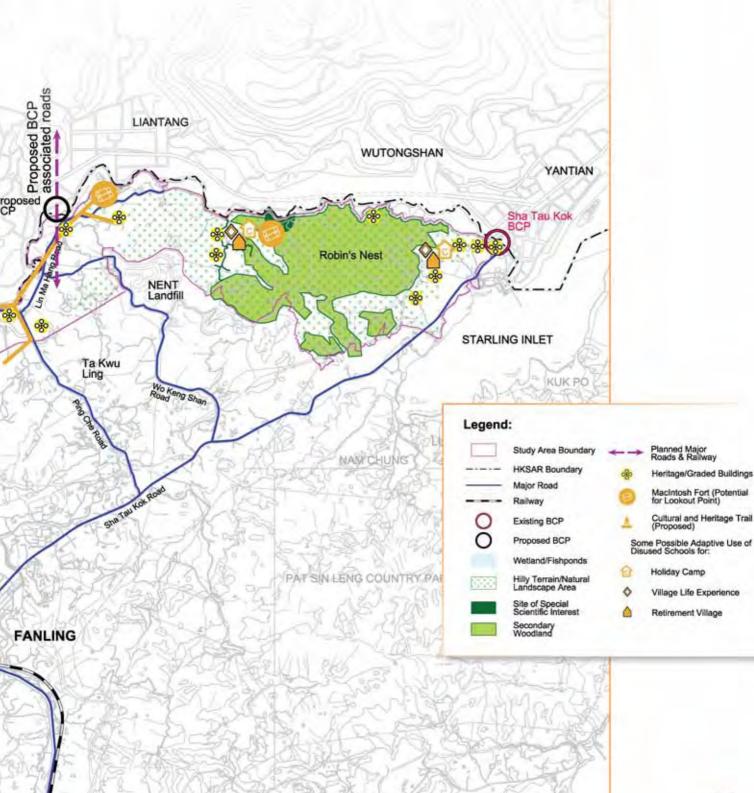


Cultural Heritage Trail Concept for an Area

Conserve Cultural Heritage Resources







Theme 3: Promote Sustainable Uses

Capitalize on the Boundary Location as well as the Natural and Cultural Heritage Resources

Identification of appropriate scale/form of development at suitable locations

Eco-Lodge

 Clearing existing ruined structures in Ma Tso Lung for Eco-Lodge as places for appreciation of natural features, fish ponds/wetlands and rural landscape.



Low density residential development at Kong Nga Po

 A new community to showcase green architecture and sustainable living concepts such as energy-saving building materials



Integration of appropriate developments inside and outside the Study Area

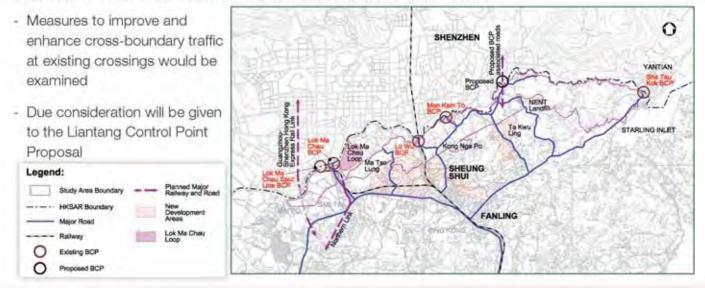
- Development Corridor along Lok Ma Chau BCP and its connecting roads linking Futian, Lok Ma Chau Loop and North Western New Territories
- Possibility for provision of land for high value-added/ hi-tech production activities and tertiary education facilities
- New Development Areas at Kwu Tung North and Fanling North to accommodate future population growth
- New Development Areas at Ping Che/Ta Kwu Ling as reception area for displaced open storage uses and special industries to meet the territorial demand







Improvement and enhancement of cross-boundary traffic movements



Identification of suitable sites for sustainable and orderly village development

- Respect rights and interests of indigenous villagers
- Promote orderly village expansion in line with the existing village settings

Improvement of Infrastructural Provision



 Upgrade existing local roads in terms of widening of carriageway and pavement, provision of lay-bys, improvement of gradient, curvature and junction design, and construction of access roads to support traffic demand (e.g. access road to Heung Yuen Wai and Tsung Yuen Ha)

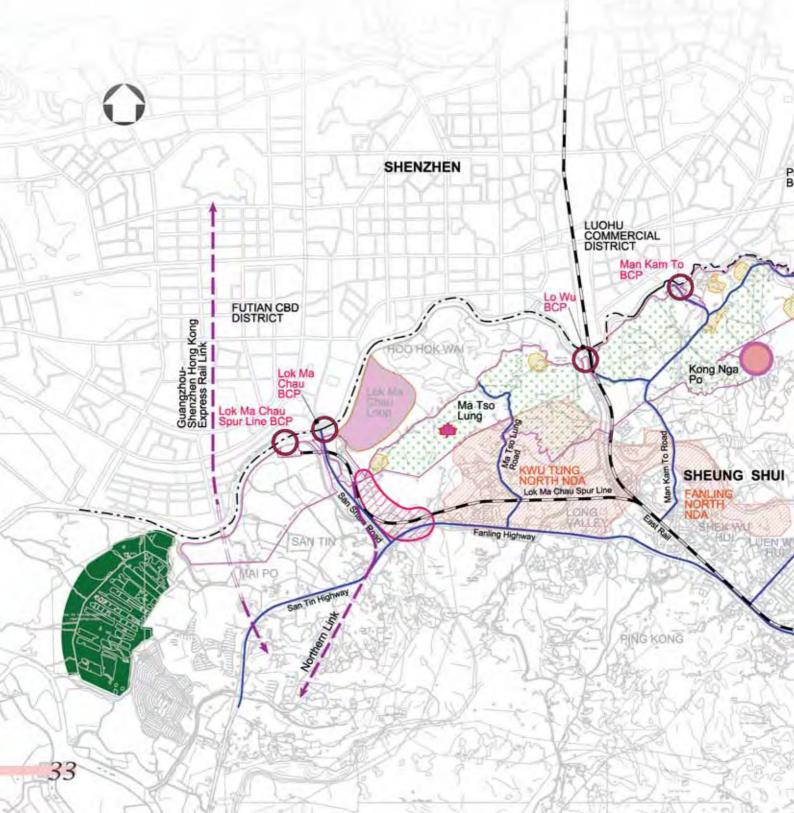


- Improve sewerage infrastructure such as sewage treatment works, local treatment works or septic tanks
- Drainage improvement works, in addition to the current study, are being proposed as part of the recommendations under various studies; upgrading of these works, where necessary, will be investigated
- Encourage improvement of gas & water supply to serve local residents

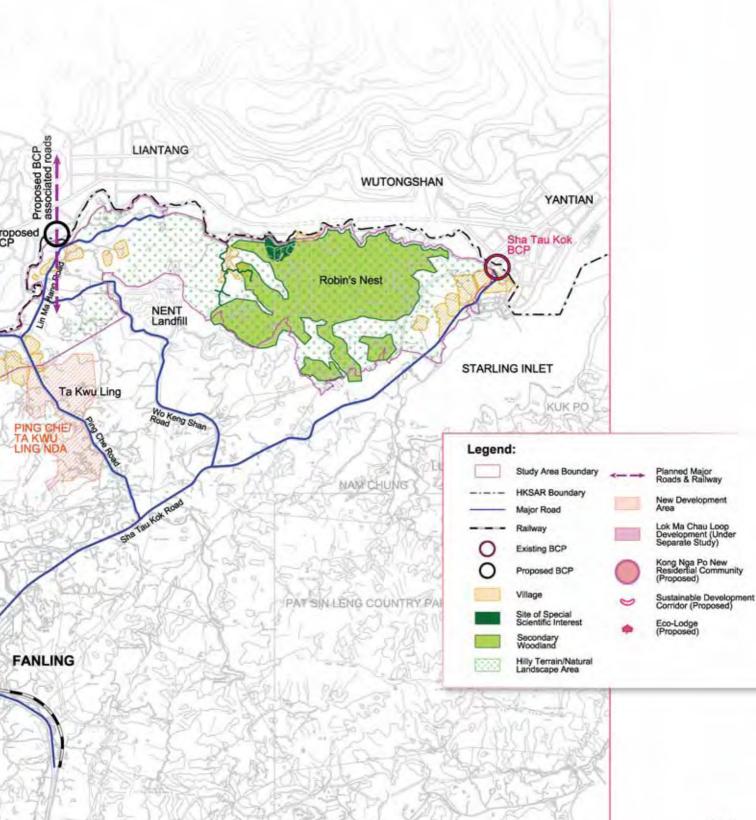
Enhancement of Social Well-being

- Improvement of infrastructure for villages including water pipes, drainage, access roads, provision of public facilities, etc. will help satisfy villagers' daily needs and improve their living conditions
- Proposals such as Village Life Experience, Cultural and Heritage Trail, Holiday Camp, Retirement Village and Environmentally Friendly Farming will help revitalize the local economy and bring job opportunities

Theme 3: Promote Sustainable Uses



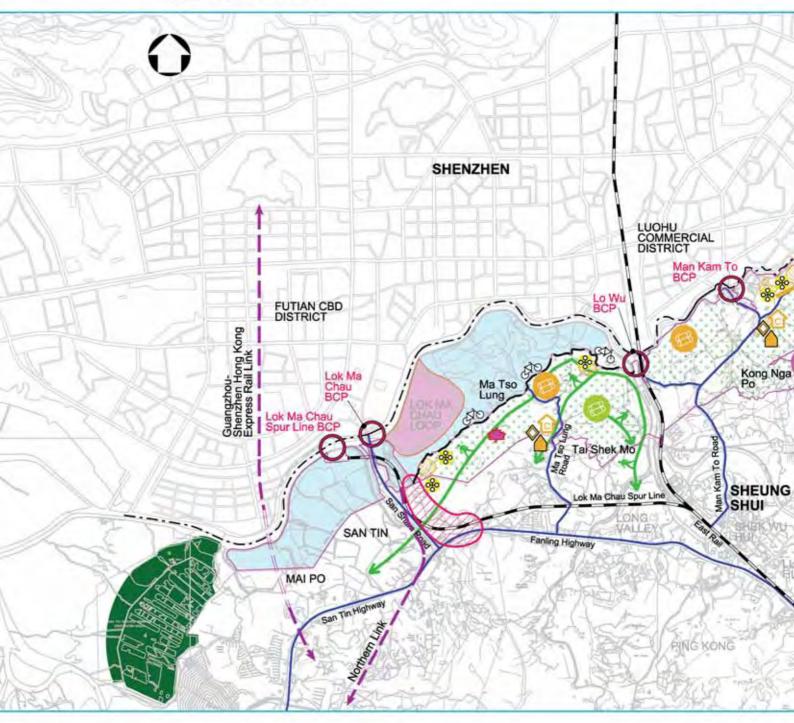


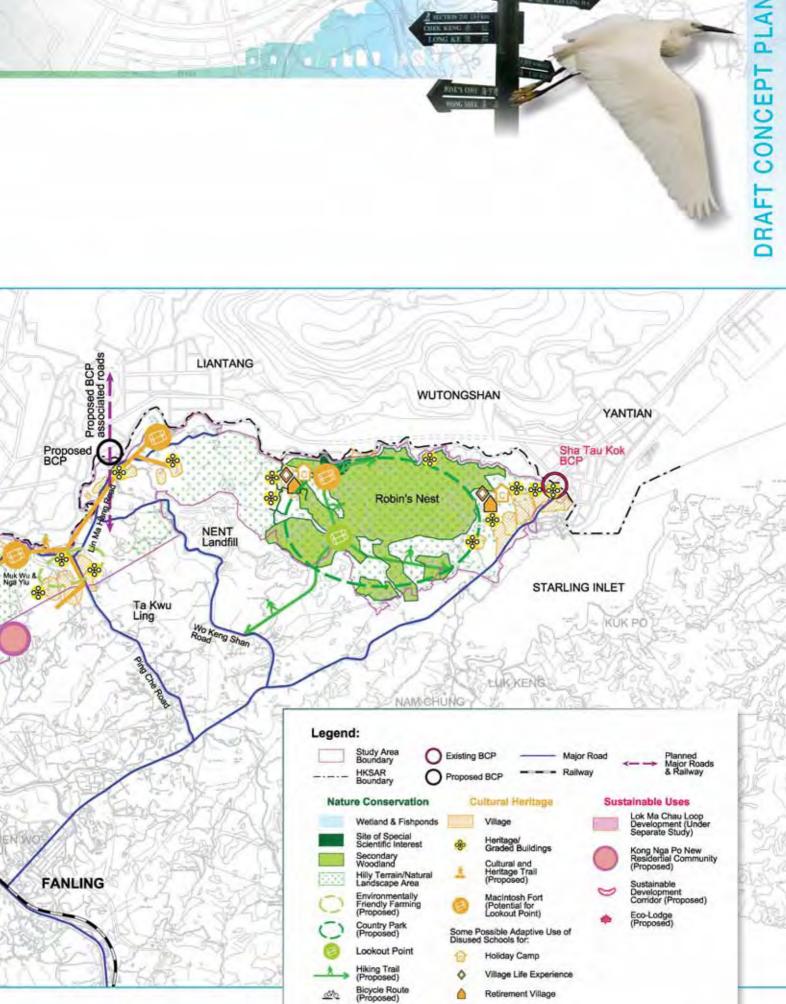


DRAFT CONCEPT PLAN

al Rost Xull

The foregoing proposals under the Three Themes, namely, Strengthen Nature Conservation, Conserve Cultural Heritage Resources, and Promote Sustainable Uses, have been integrated into the Draft Concept Plan. These land use proposals are complementary in the formulation of an envisioned "A Belt of Conservation, Cultural Heritage and Sustainable Uses between Hong Kong and Shenzhen"





de

Retirement Village

WAY FORWARD

At this stage of the Study, our attention is focus on whether the Draft Concept Plan reflects the community vision for this strategically located area. Based on the public comments received, the proposals in the Draft Concept Plan will be refined and further developed. More detailed technical assessments will be undertaken with a view to formulating a Draft Development Plan for the Second Stage Community Engagement.

YOUR VIEWS

Written Comments

Please consider the following issues when providing your comments:

- What is your vision for the Frontier Closed Area?
- Do you have any comments on the proposed development themes?
- Do you have any comments on the proposals to strengthen conservation?
- Do you have any comments on the proposals to conserve cultural heritage?
- Do you have any comments on the proposals to promote sustainable uses that capitalize on the boundary location as well as the natural and cultural heritage resources?
- What land use proposals you support or not support and why?
- Do you have any comments and other suggestions on the Draft Concept Plan?

You are encouraged to submit your written comments to us by **8 August 2008**:

By post : Studies and Research Section Planning Department 16/F North Point Government Offices 333 Java Road, North Point, Hong Kong (Ref. Land Use Planning for the Closed Area)

By fax: : 2522 8524 By email : srpd@pland.gov.hk Online: You may also send us your views via the form on the website of the Study:

http://www.pland.gov.hk/misc/FCA/ frontier_eng/frontier_e4.htm

FURTHER INFORMATION

Background information of this Study is available at Planning Department's website:

http://www.pland.gov.hk/

Note:

A person or an organization providing any comments and views to the Land Use Planning for the Closed Area shall be deemed to have given consent to the Planning Department to use or publish, including posting onto an appropriate website, the whole or part of the comments and views (with the exception of personal data). Otherwise, please state so when providing comments and views.